# DEFINING THE LEVEL AND SCALE **OF STUDY AREA DESK STUDY PHASE** vertical and horizontal landscape structure analysis FIELD STUDY PHASE **DEFINING TYPES** OF LANDSCAPE **CHARACTER**

#### ID OF LANDSCAPE CHARACTER TYPES

## INTERPRETATION OF THE LANDSCAPE CHARACTER TYPE

#### STRUCTURE of the LCT

LANDSCAPE PATTERN relief / ecological / cultural

COMPOSITION AND CONFIGURATION green infrastructure / hydrographic / agricultural / built structure

VISUAL ELEMENTS proposal for the protection of views and ambient units

#### FUNCTION of the LCT

provisioning ecosystem services regulating ecosystem services

#### MEANING of the LCT

cultural ecosystem services

#### CHANGE of the LCT

retrospective analysis dynamic of development

### SENSITIVITY ASSESSMENT

#### VISUAL LC SENSITIVITY

view from the landscape area /
degree of openness / landscape diversity / balance / exsistance of
water surfaces /
edges / shapes in the landscape
image /
color in the landscape image

#### LC SENSITIVITY

cumulative value of ecosystem services

# OVERALL SENSITIVITY OF LANDSCAPE CHARACTER

low / moderate / high / very high sensitivity

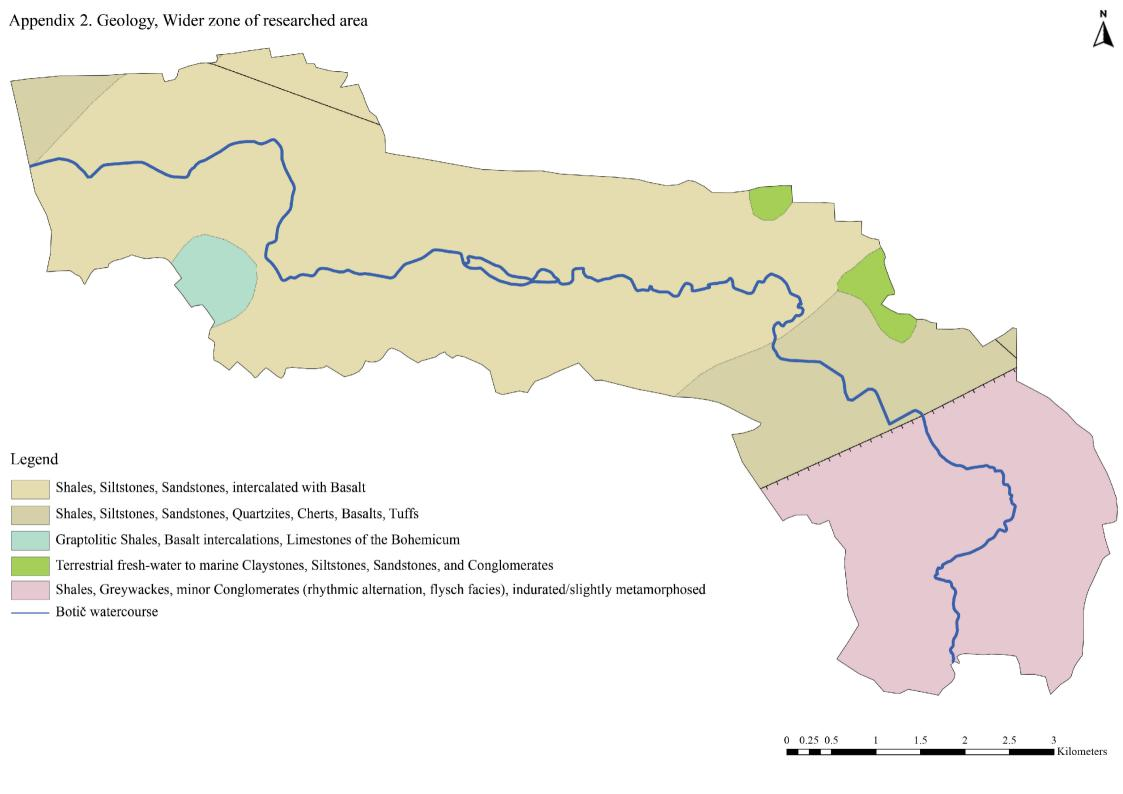
### LANDSCAPE MANAGEMENT RULES

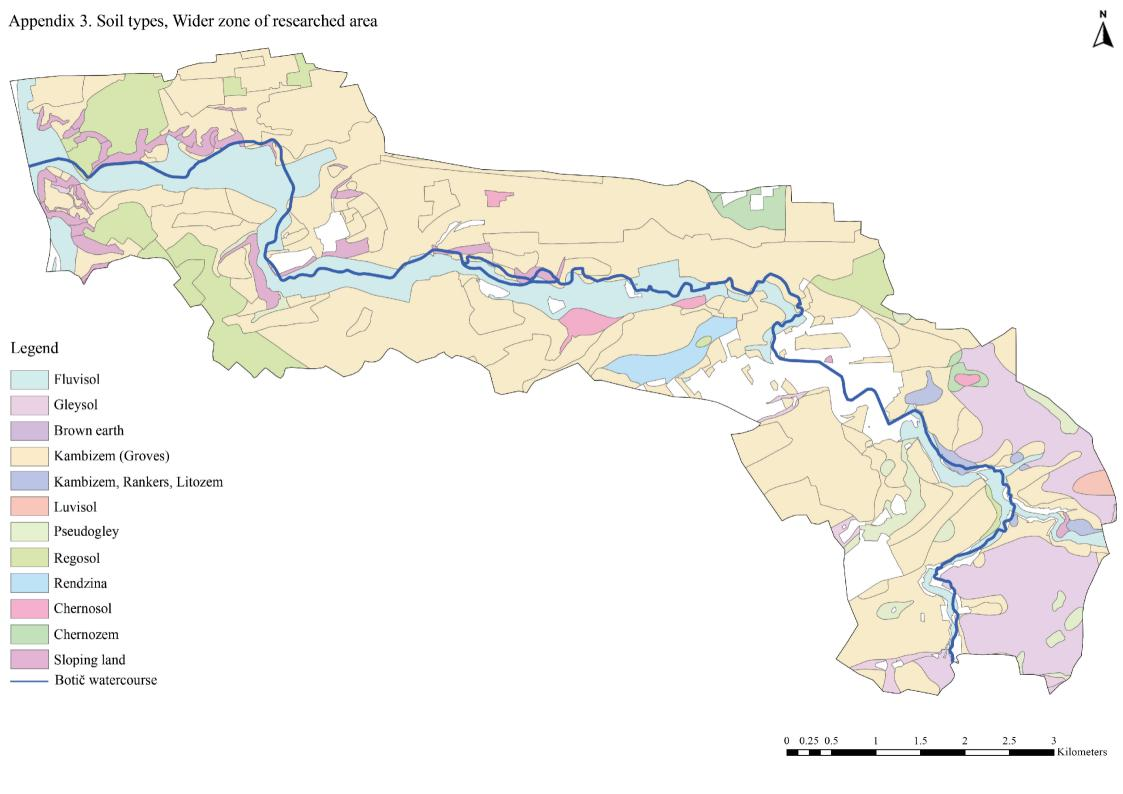
reconstruction / revitalization / restoration / conservation

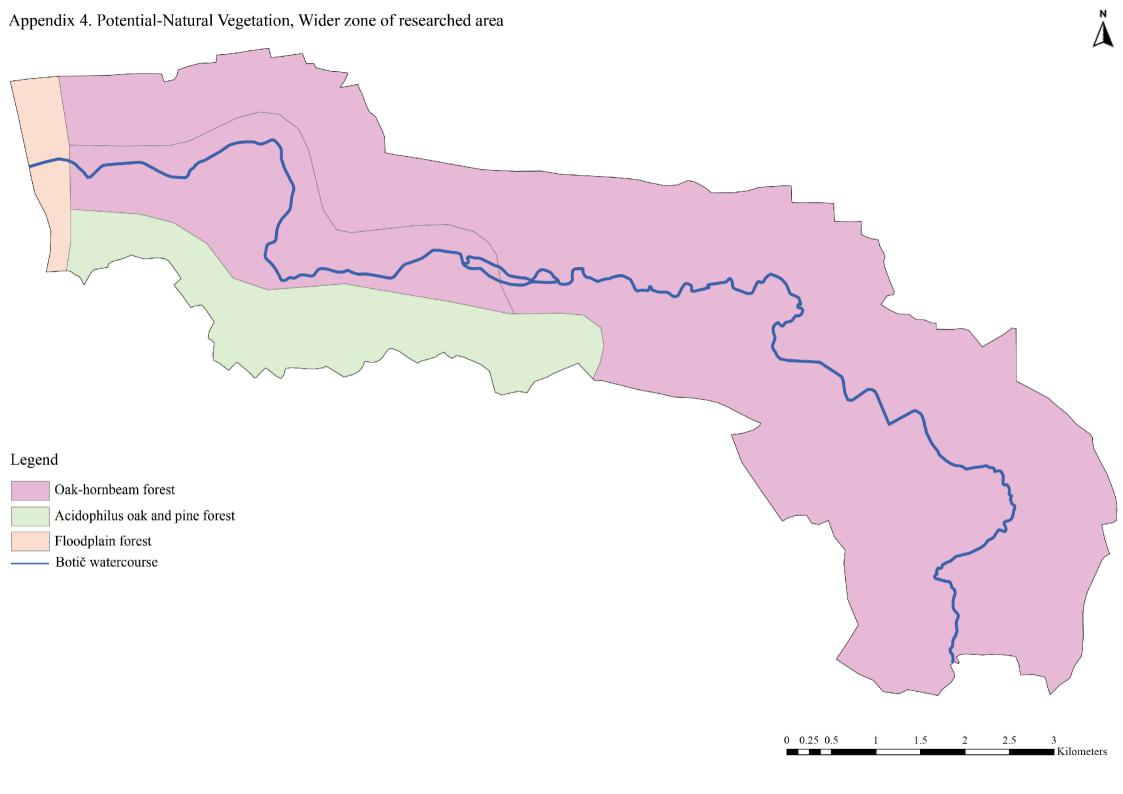
### MORPHOLOGICAL-ECOLOGICAL RULES

green infrastructure / porosity / edges / views

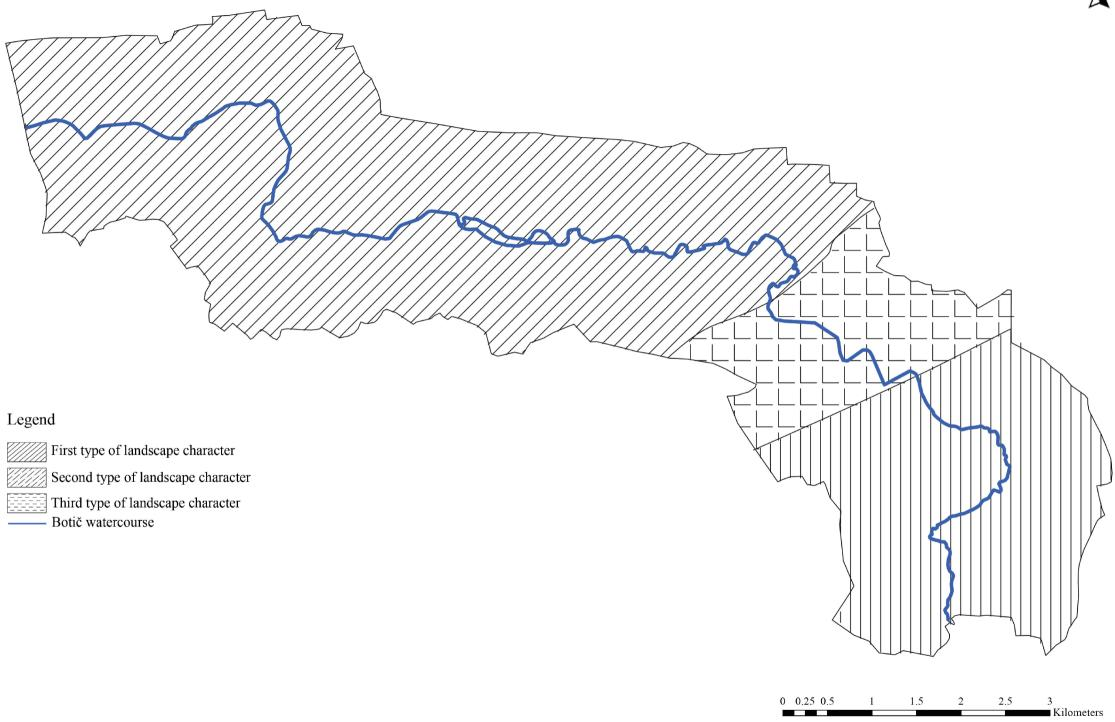
#### LANDSCAPE-DESIGN RULES

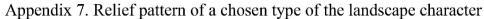




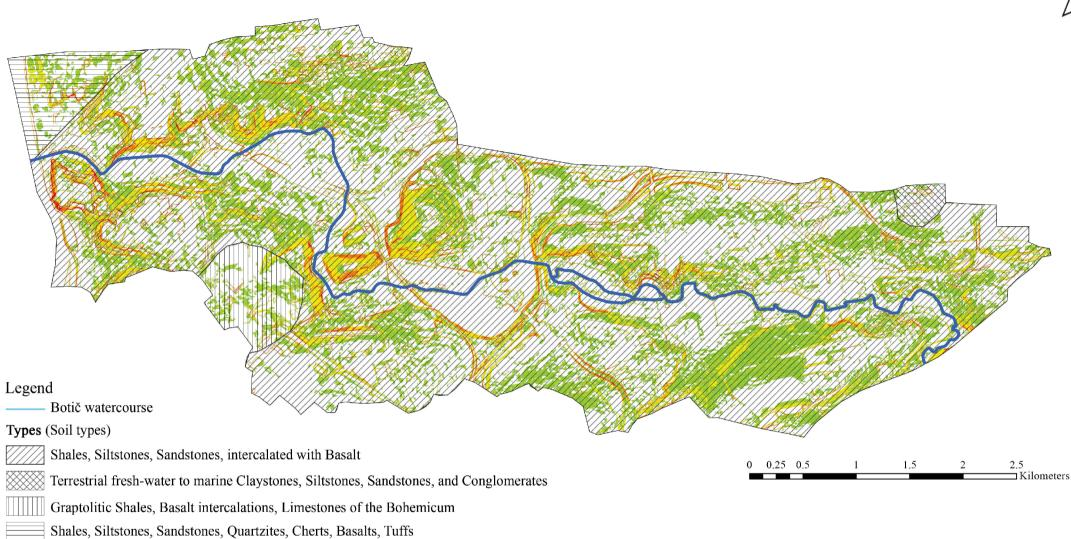












Subtypes Slope (° / %)

0 - 3° / 0 - 1%

\_\_\_\_\_

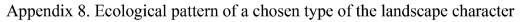
3 - 8° / 1- 2%

8 - 17° / 2 - 5%

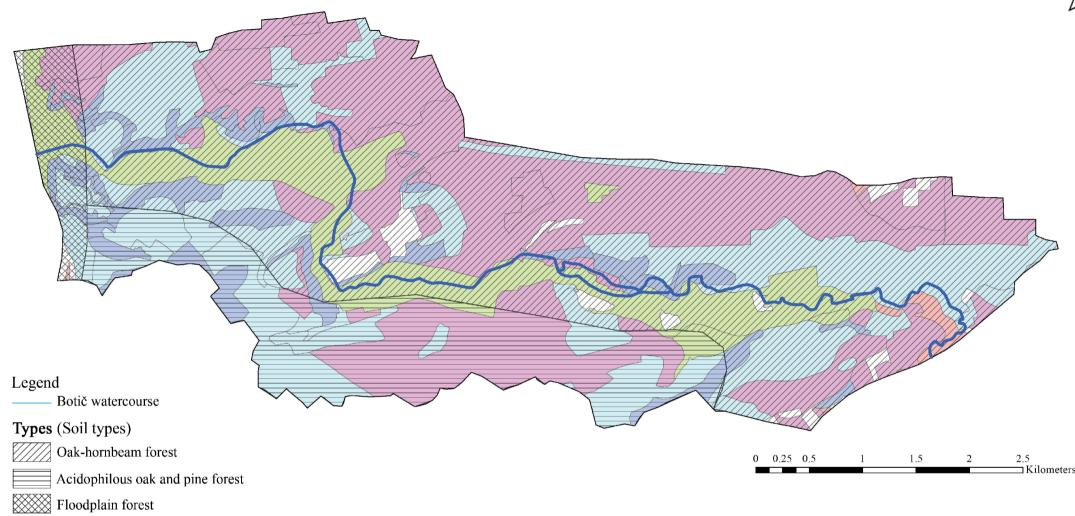
17 - 27° / 5 - 8%

27 - 40° / 8 - 11%

> 40° /> 11%



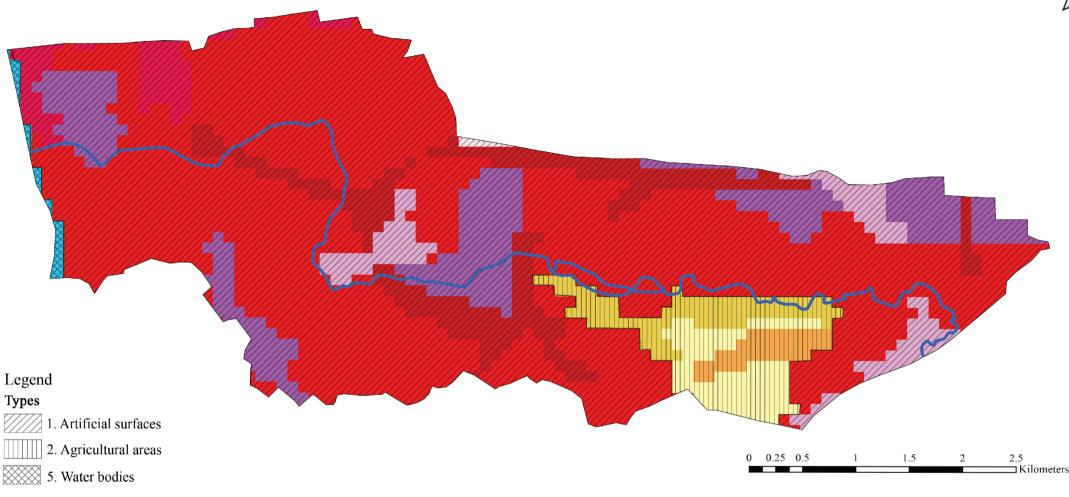




### **Subtypes** Protection classes

IV





### Subtypes

- 1.1. Urban fabric
- 1.1.1. Continuous urban fabric
- 1.1.2. Discontinuous urban fabric
- 1.2. Industrial, commercial and tranport units
- 1.2.1. Industrial or commercial units
- 1.2.2. Road and rail networks and associated land
- 1.4. Artificial non-agricultural vegetated areas
- 1.4.1. Green urban areas
- 1.4.2. Sport and leisure facilities

- 2.1. Arable land
  - 2.1.1. Non-irrigated arable land
- 2.2. Permanent crops
- 2.2.2. Fruit trees and berry plantations
- 2.4. Heterogeneous agricultural areas
- 2.4.3. Land principally occupied by agriculture, with significant areas of natural vegetation
- 5.1. Inland waters
- 5.1.1. Water courses
  - Botič watercourse